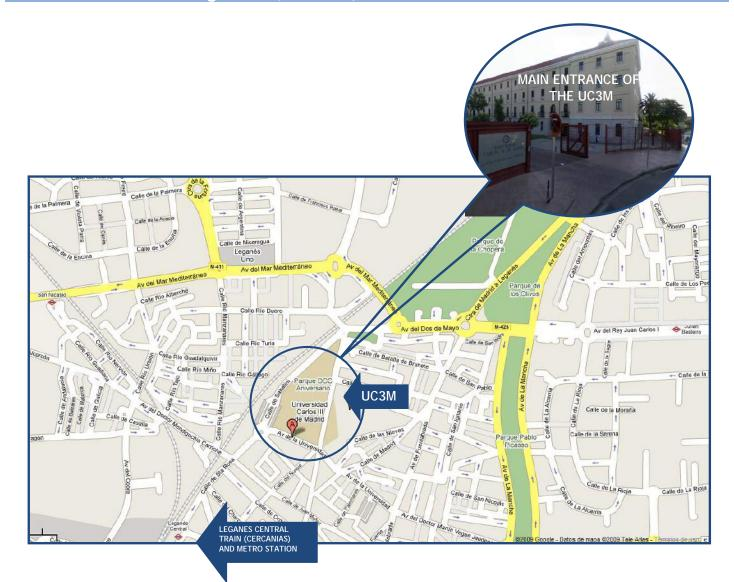


How to arrive to the University Carlos III of Madrid, Avenida de la Universidad 30, Leganes (Madrid)



Map showing the location of the University Carlos III of Madrid:

- <u>Telematics Department Offices at University Carlos III of Madrid</u> Avenida de la Universidad, 30 28911 Leganes (Madrid)
 - The nearest public transport access is: Leganes Central Train (Cercanias) and Metro station (Line 12 MetroSur)

Larger version of above map



COMING BY CAR

Time required coming by car

- From centre of city of Madrid: Approximately 22 minutes outside of peak hours
- From Madrid-Barajas Airport: Approximately 31 minutes outside of peak hours

Coming by car from the East on the M-40 or M30

- If you are coming via the M30 eastbound take the super-south node and then the M40 westbound, or take the Toledo-bound motorway and then the westbound M40.
- If you are coming from the Toledo motorway take the M40 westbound.

Once on the M40 take Exit 27 direction Badajoz/Leganes/R-5/Via Lusitana/Toledo. Upon exiting the M40, take *immediately* the ramp to the right, indicated direction Leganes/Via Lusitana. Stay in the left hand lane of the ramp until you reach a roundabout. At this roundabout go to the left (you will pass over the M40), taking the third exit - a dual carriageway which is signposted M425 Leganes. Continue on this dual carriageway, going straight ahead at several roundabouts - following the road signage to "Leganes" and "Centro Urbano" until you reach a roundabout with three large sculptures of heads on top of pillars. (On the map above you will see a road coming from the top right hand side, labeled "Ctra de Madrid a Leganes" - this roundabout is shown and "Avda. Del Dos de Mayo" clearly labeled). This is known as the "Glorieta Fuente de Leganes" - the Leganes Fountain roundabout. Take the first exit towards the Avda. del Dos de Mayo, which is also signposted "B° de la Fortuna/Alcorcón". The next roundabout features a statue of a horse with four heads. (This is known locally as the "Glorieta Caballo de Agua".)

At this roundabout take the second exit Avda. del Dos de Mayo. Go straight over and turn left toward Calle de Sabatini. Continue straight onto Calle de Sabatini and at the roundabout, take the 3rd exit onto Avda. de la Universidad.

Coming by car from the West on the M-40 or M30

From the M40 take exit 28-B direction the motorway M45/M-45 toward Toledo/R-5/A-42/Badajoz. (Take care, because there is another exit before this one which is indicated "Leganes" which you should not take).

Take exit 2 to merge onto M-425 toward Leganés Take the 2B direction Leganes and go through 2 roundabouts. Slight left at Carretera de Madrid a Leganés/M-425.



At Glorieta Fuente de Leganés, take the 2nd exit onto Avda. de Fuenlabrada and slight right at Calle de Madrid. At least slight right at Avda. de la Universidad, the University is on your right. You will find the UC3M parking entrance few meters after the red Building on right.

Parking

In front of our building, with its entrance on Avda. de la Universidad and next to the roundabout, there is a car park with restricted access to UC3M personnel, which sometimes has spare spaces which visitors may use. However, in order to access it permission must be requested from the University in advance (please contact the Travel Coordinator - see details below). Failing this, you can also find a public parking called "Emsule" in Calle de Sabatini (no number), in front of the white university Building known as "Sabatini", where the main entrance to the University is located. (See "Useful Contacts" section for information on parking rates).

COMING BY PUBLIC TRANSPORT

- Map of Cercanias Regional Rail Network PDF
- Map of Metro Underground Network PDF
 Bus information

From Madrid city centre:

- <u>Cercanías regional rail network:</u> Approximate journey duration: 30 minutes. Take Line C-5 from "Atocha Renfe" station (direction Fuenlabrada/Humanes) to "Leganes Central". UC3M is approximately 6 minutes by foot from the station (see the map above). (Take the left hand exit to "Calle Virgen del Camino" and follow on a straight ahead on to "Calle Santa Rosa". You will find the University to the right of the first roundabout).
- Metro underground system*: Approximate journey duration: 1 hour. Take Line 1 from "Atocha Renfe" station (direction "Pinar de Chamartin"), getting off at "Tribunal". Then take Line 10 until last station "Puerta del Sur". Then take Line 12* (also known as MetroSur) to "Leganes Central". UC3M is approximately 6 minutes by foot from the station (see the map above). (Take the left hand exit to "Calle Virgen del Camino" and follow on a straight ahead on to "Calle Santa Rosa". You will find the University to the right of the first roundabout).

*TICKETS: MetroMadrid and MetroSur are different Railway Network Systems. Thus you will need to purchase a single ticket named "Sencillo Combinado" which will allow you to use both the MetroMadrid and MetroSur Networks. You may also choose to purchase a "Sencillo MetroMadrid" single ticket valid up to "Puerta del Sur" and a "Sencillo MetroSur" single ticket valid from "Puerta del Sur" onwards.

• Bus:



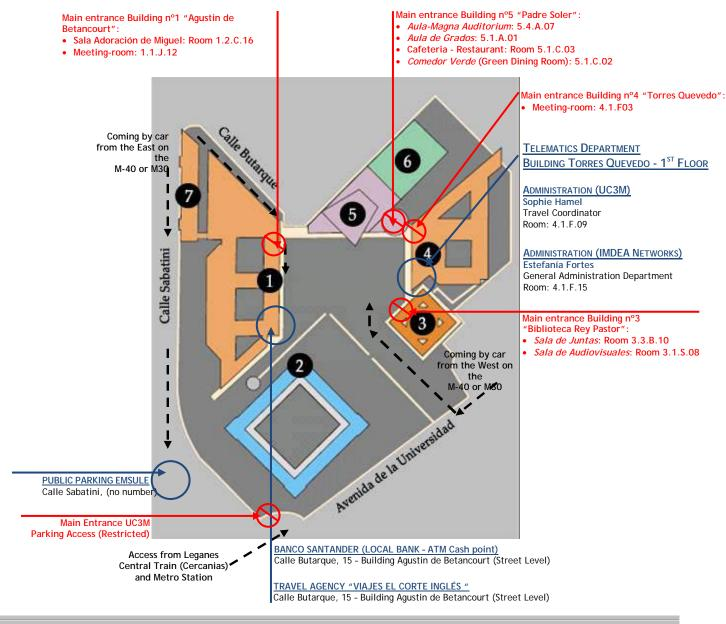
- o 432 Madrid (Villaverde Bajo Cruce) Leganes
- o 480 Madrid (Plaza Elíptica) Leganes
- o 484 Madrid (Oporto) Leganes
- 486 Madrid (Plaza Eliptica) Leganes (Valdepelayo) until RENFE/Metro "Leganes Central" station. UC3M is approximately 6 minutes by foot from the station (see the map above)

From Madrid-Barajas Airport:

- Metro underground system*: Approximate journey duration: 1 hour 15 minutes. Take Line 8 from either "Aeropuerto T4" or "Aeropuerto T1-T2-T3" station to "Nuevos Ministerios" station in the centre of Madrid. Then take Line 10 until the last station "Puerta del Sur". From there, take Line 12* (also known as MetroSur) to "Leganes Central". UC3M is approximately 6 minutes by foot from the station (see the map above). (Take the left hand exit to "Calle Virgen del Camino" and follow on a straight ahead on to "Calle Santa Rosa". You will find the University to the right of the first roundabout).
 - * TICKETS: MetroMadrid and MetroSur are different Railway Network Systems. Thus you will need to purchase a single ticket named "Sencillo Combinado Metro+Suplemento Aeropuerto", which will allow you to use both the MetroMadrid and MetroSur Networks. (You may also choose to purchase a "Sencillo+Suplemento Aeropuerto" single ticket valid up to "Puerta del Sur" and a "Sencillo MetroSur" single ticket valid from "Puerta del Sur" onwards. The total price is equivalent).
- Metro underground combined with Cercanias regional rail network*: Approximate journey duration: 1 hour. Take Line 8 from either "Aeropuerto T4" or "Aeropuerto T1-T2-T3" station to "Nuevos Ministerios" station in the centre of Madrid. Then take Line C-2 (direction "Guadalajara") of the Cercanias Network from "Nuevos Ministerios" to "Atocha Renfe" station. From there, take Line C-5 (direction "Fuenlabrada") from "Atocha Renfe" to "Leganes Central". UC3M is approximately 6 minutes by foot from the station (see the map above). (Take the left hand exit to "Calle Virgen del Camino" and follow on a straight ahead on to "Calle Santa Rosa". You will find the University to the right of the first roundabout).
 - * <u>TICKETS</u>: MetroMadrid and Cercanias are different Railway Network Systems. Thus, you will need to purchase a single ticket named "Sencillo+Suplemento Aeropuerto" which will allow you to use the MetroMadrid Network from the Airport to "Nuevos Ministerios". From there you will need to purchase a Cercanias single ticket or "Billete Sencillo" to "Leganes Central" station.



How to find your way around the UC3M Leganes Campus - USEFUL LOCATIONS



1. Building Agustin de Betancourt University Departments

Laboratories and Workshops Computer Service Classrooms Commercial Area

2. Building Sabatini

Rectorat
University Direction
University Departments
UC3M Foundation
Residence
Cafeteria
Administration Services
Student Information

CAMPUS SERVICES

3. Building Biblioteca Rey Pastor Library Archive

4. Building Torres Quevedo Telematics Department University Departments

Classrooms

Building Padre Soler Aula-Magna Auditorium

Aula de Grados Cafeteria - restaurant

6. Sportscenter

7. Building Juan Benet University Departments Classrooms OTRI



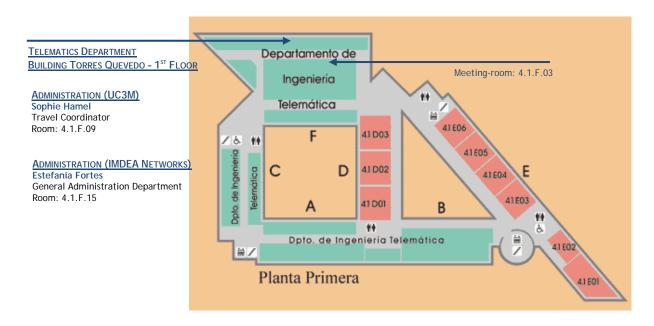
How to find your way around the UC3M Campus - In pictures



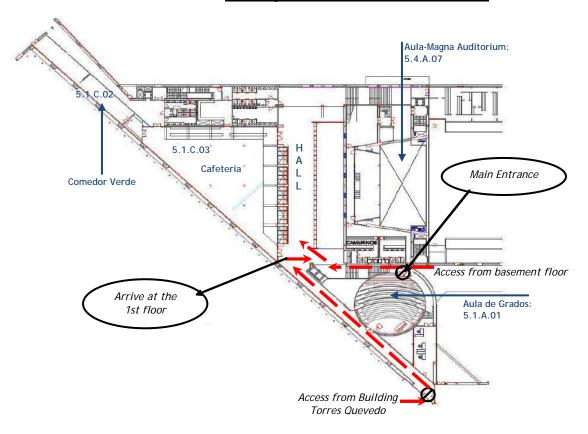


USEFUL VENUE LOCATIONS - FLOOR MAPS:

Building Torres Quevedo (no. 4) - 1st Floor

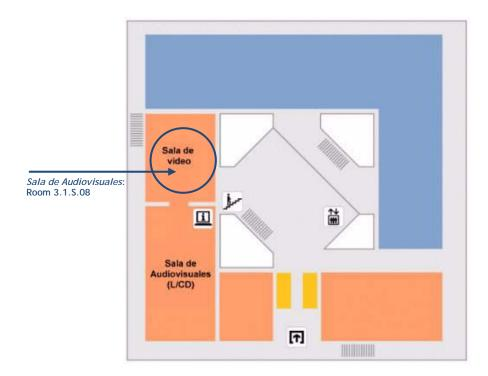


Building Padre Soler (no. 5) - 1st Floor

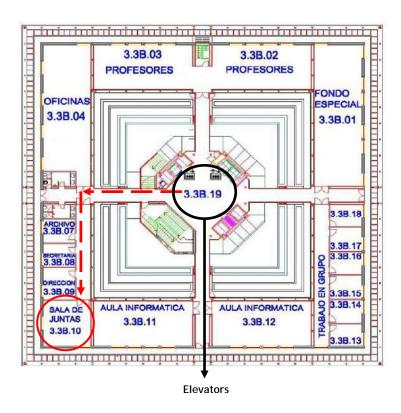




Building Biblioteca Rey Pastor (no.3) - Basement Floor

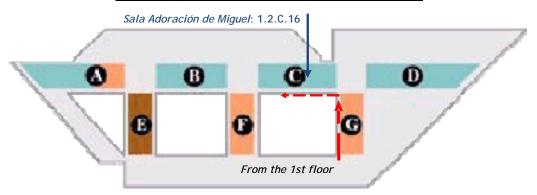


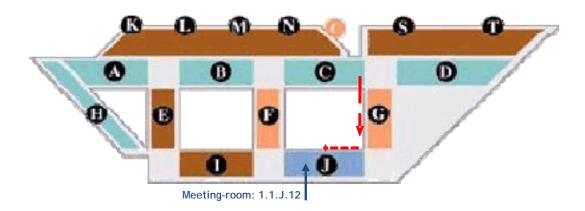
Building Biblioteca Rey Pastor (no.3) - 3rd Floor





Building Agustin de Betancourt (no.1) - 2nd Floor







USEFUL CONTACTS:

o **LOCATIONS**

PUBLIC PARKING EMSULE

Calle Sabatini, (no number)	Prices:	
28911 Leganes (Madrid)	o 0,02€/minute	
	o Maximum Price: 12€	
o Distance to UC3M: 30 meters (2 minutes	Opening Times:	
walk approx)	o Mon - Sat: 7:30 - 23:30	
	o Sun & Bank Holidays: Closed	

TRAVEL AGENCY "VIAJES EL CORTE INGLÉS "

Calle Butarque, 15 - Building Agustin de	<u>Email</u>	uc3mleganes@viajeseci.es
Betancourt (Street level)	<u>Phone</u>	+ 34 91 680 2088
	<u>Fax</u>	+ 34 91 680 5861
	<u>Web</u>	viajes.elcorteingles.es
Opening Times:		
o Mon - Fri: 09:00-15:00 / 16:00- 18:00		
o Easter:		
♦ Mon-Wed: 9:00-15:00		
 Christmas, Epiphany and July: 		
❖ Mon - Fri: 9:00-15:00		

BANCO SANTANDER (LOCAL BANK - ATM Cash Point)

Calle Butarque, 15 - Building Agustin de	Opening Times:	
Betancourt (Street level)	o Mon - Tue: 09:00-14:00 / 16:00- 18:00	
	o Fri: 09:00- 14:00	